Street-level air pollution, health disparities, and advocacy



Margaret Gordon, Brian Beveridge West Oakland Environmental Indicators Project

Maria Harris, Ananya Roy, Gabriela Zayas del Rio, Fern Uennatornwaranggoon Environmental Defense Fund

San Francisco Bay Area



- Three major freeways
- Port of Oakland (5th largest in US)
- Daily truck volume = 7,200 on surface streets. More than 50% port trucks.
- Railyard
- Industrial land uses related to goods movement in close proximity to residences

West Oakland



Air pollution is a key public health concern



West Oakland has worse health outcomes than region

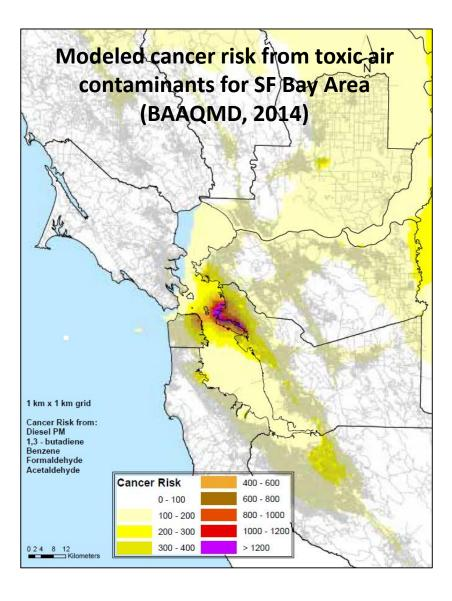
Higher rates of stroke and congestive heart failure

Life expectancy 7 years shorter than more affluent neighborhoods in nearby Oakland hills

Child asthma hospitalization rate ~2x higher than Alameda County (ACPHD, 2015)

 10:1 ratio for asthma hospitalization rate of black versus white children in Oakland (2018 Oakland Equity Indicators Report)





West Oakland Environmental Indicators Project



Our Mission

- Increase environmental justice, public health, air quality and landuse awareness
- Encourage environmental justice education and solutions to problems facing West Oakland residents who bear the brunt of disproportionate exposure
- Provide motivational leadership development to West Oakland residents
- Inform the neighborhood of advocacy tools, help set priorities, foster political education, and make research and data available

Air Quality

Common Sense Projectwith Intel Labs Berkeley

Provides opportunity to:

- Engage citizens in air quality monitoring and management practices
- Fill in the gaps in state monitoring networks, and
- Use new data sources for scientific research.



Collaborative Model

Sharing the process and the power

Everyone is welcome at the table:

- Community residents
- City of Oakland
- Port of Oakland
- Local Businesses
- Other NGOs
- Regulatory Agencies:
 - Federal US EPA
 - Regional Bay Area Air Quality Management District

• Local – Alameda County Department of Public Health

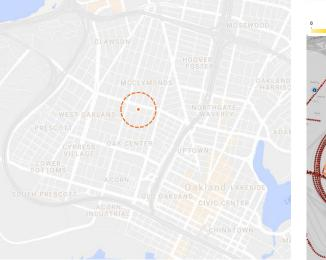


Mapping hyperlocal air pollution & health risks

Regulatory air pollution monitoring for West Oakland, CA: 1 stationary site

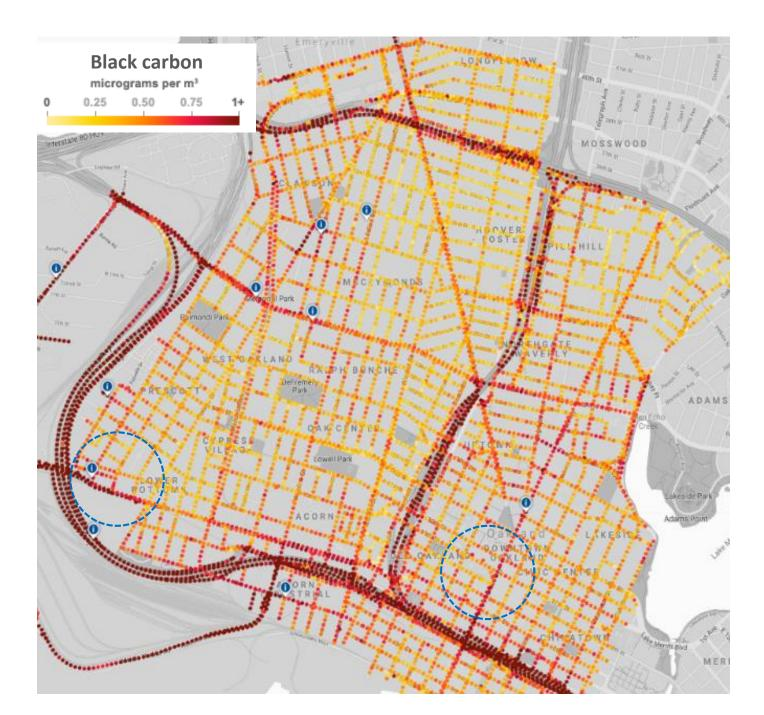


Data: 1 year of air pollution measurements (BC, NO, NO₂) using fast response sensors on Google Street View cars.





Finding: Within West Oakland, some areas had **5-8 times** higher median pollution levels than others. Many parts of the neighborhood had higher air pollution than levels measured at the central regulatory monitor.



Mapping hyperlocal air pollution & health risks

Regulatory air pollution monitoring for West Oakland, CA: 1 stationary site





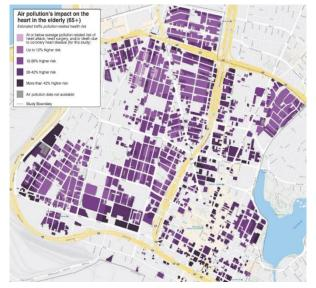
Data: 1 year of air pollution measurements (BC, NO, NO₂) using fast response sensors on Google Street View cars.



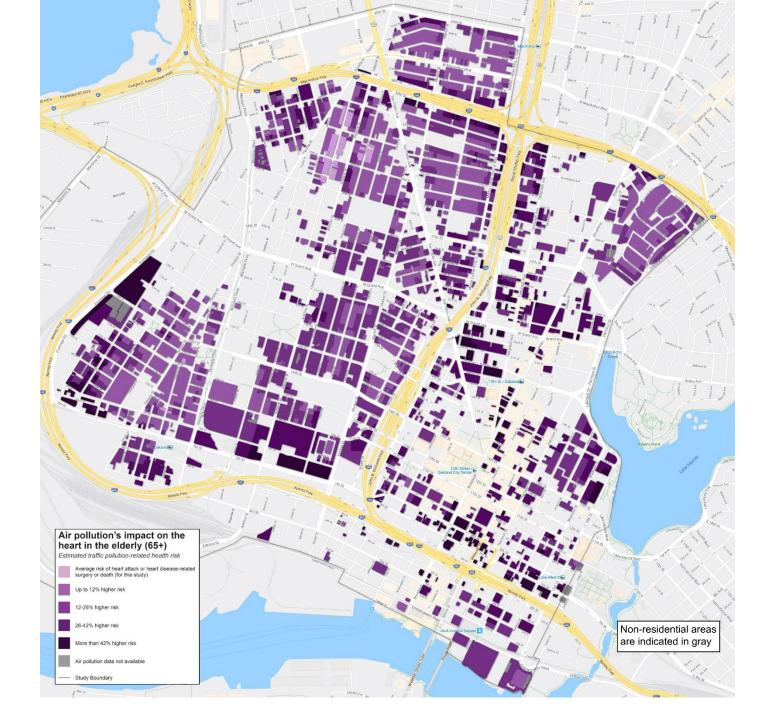
Finding: Within West Oakland, some areas had **5-8 times** higher median pollution levels than others. Many parts of the neighborhood had higher air pollution than levels measured at the central regulatory monitor.



Data: Electronic medical records of 41K people insured by Kaiser Permanente health care, linked with air pollution at residential address.



Finding: Elderly residents (age 65+) living in areas of West Oakland with the highest concentrations of NO_2 would have >40% greater risk of a cardiovascular disease event than those in less polluted areas of the neighborhood.



How do we enable translation of hyperlocal air pollution data to action?

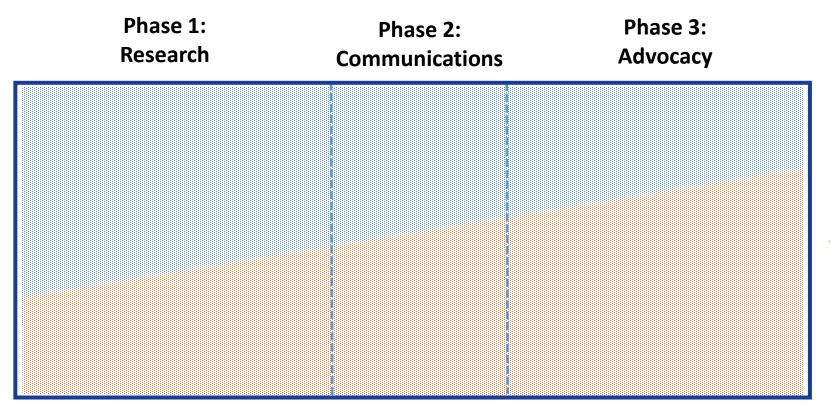
Trust-based partnership between researchers and community advocates

IV. Principles for Partnership

To achieve the goals of the Partnership, Partners are expected to:

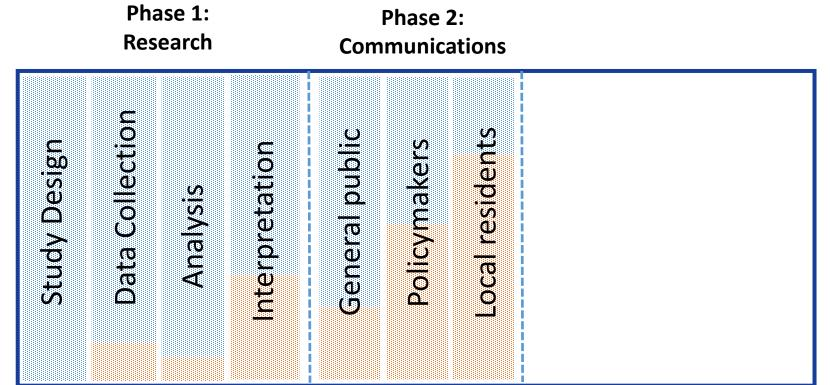
- Share data and information about their own mission and activities in order to assist each other and the Collaborative as a whole in meeting its goals.
- Keep each other informed of actions, initiatives and legislation/regulation that may contribute to or detract from the goals.
- Coordinate activities that have the potential to complement or conflict with each other.
- Identify existing and additional technical/scientific resources that could be applied to the goals, and assist each other in obtaining or utilizing those resources.
- Identify and participate in joint activities that could benefit the goals.
- Identify obstacles to achieving the goals and develop solutions to overcoming them.
- Think creatively about how Partners can work together to utilize scientific evidence to make a difference in the wellbeing of the West Oakland community.
- Respect each other's individual roles and contributions and any limitations a Collaborator may have with regard to resources.

Long term commitment and investment



Researchers

Long term commitment and investment



Researchers

Compelling and accessible communications

Interactive online maps

Explore: Interactive map and points of interest

Black carbon Nitric oxide Nitrogen dioxide

Black carbon particles come from burning fuel, especially diesel, wood and coal. High exposure is associated with heart attacks, stroke and some forms of cancer.



Educational events at local schools



Information sessions for residents



Briefings for legislators and policymakers (local, regional, and state)

Mapping Street Level Air Pollution in Oaklan Neighborhoods Using Google Street View Com

Votime), a resident led community weromental justice organization, comes to this scentic presentation comes to this scentic presentation and project in the scentic production at a local trans. Natorgia to used Google Street Vew cars in air politicion at a local transmission in air politicion and create maps that of the local create transmission.

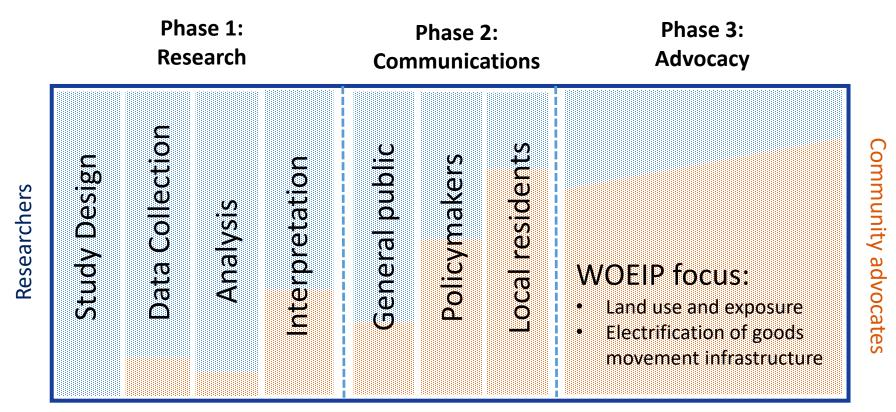


of the significant and reduced meansurance of results of the significant of the significant of the significant infections. This can cause problems such as whereary comparing, costs, fault branches, for the significant of the significant of the significant whereary compares in the significant of the instance, some the advantant of the significant of the means with the significant of the significant of the times higher than fixed to the significant times higher than fixed of the significant of the significant of the significant of the significant times higher than fixed of the significant of the significant is the significant of the significant of the significant is the significant of the significant of the significant is the significant of the s

single chy block while chy here within a single chy block while chy here a single chy block here comer of 7h and Vibod which shi along a fruck nouse and downeave shich shi along a fruck nouse and downeave, thereasy and the Part of Castland, block calibon levels here are baces as here as the



Long term commitment and investment



Data to Action



- West Oakland selected as first Bay Area community to develop a community air plan under California's new air quality management legislation, AB617, which calls for exposure reductions in communities most impacted by air pollution.
- WOEIP leading steering committee to develop plan incorporating learnings from hyperlocal pollution and health studies.

Thank you



West Oakland Environmental Indicators Project know which way the wind blows

Ms. Margaret Gordon margaret.woeip@gmail.com www.woeip.org



Maria Harris, PhD <u>mharris@edf.org</u> <u>https://www.edf.org/airqualitymaps</u>

Additional Slides

West Oakland Community Air Plan

Port of Oakland

- Reduce emissions from existing technologies
- Adopt cleaner technologies; invest in zero emission equipment & infrastructure

Truck Management

- More enforcement officers; training
- Truck signage;
 truck driver
 education
- Improved truck routes

City Planning

- Conditional Use Permits: sunset industrial uses near residential areas
- Provide incentives/support for relocation
- Exposure mitigation (pollution barriers, air filtration etc.)

Point Source Permitting

- Address cumulative impacts as a factor in local emissions permitting
- Limit permits near residential areas and in areas with already elevated air pollution